PLAN OF SUBDIVISION PS839761V EDITION 1 Council Name: Greater Bendigo City Council LOCATION OF LAND SPEAR Reference Number: S172256J PARISH: BAGSHOT TOWNSHIP: SECTION: 12 CROWN ALLOTMENT: 3 (PART) **CROWN PORTION:** TITLE REFERENCE: C/T VOL 12295 FOL 942 LAST PLAN REFERENCE: LOT E ON PS834199W POSTAL ADDRESS: WARATAH ROAD (at time of subdivision) BAGSHOT 3551 MGA2020 CO-ORDINATES: E: 264 280 ZONE: 55 (of approx centre of land in plan) N: 5 939 260 **VESTING OF ROADS AND/OR RESERVES NOTATIONS** COUNCIL / BODY / PERSON **IDENTIFIER** Lots 1-200 (both inclusive), Lot 211 and Lots A-F (both inclusive) have been CITY OF GREATER BENDIGO ROAD R-1 omitted from this plan. **RESERVE NO 1** CITY OF GREATER BENDIGO Further purpose of plan: Removal of part of Easement shown E-1 on PS815341E where now contained in Namatira Boulevard. Removal of part of Easement shown E-5 on PS834199W where now contained in **NOTATIONS** Namatiira Boulevard. Removal of Easement show E-7 on PS834199W where now contained in Waratah **DEPTH LIMITATION: DOES NOT APPLY** Road and Reserve No 1 on this plan. SURVEY: Grounds for Variation: This plan is based on survey By consent of the relevant authority under the powers of Section 6(1)(k)(iii) Subdivision Act 1988 This is not a staged subdivision Planning Permit No. AM/514/2017/A, DSD/568/2020 This survey has been connected to permanent marks No(s). 6, 17 & 19 In Proclaimed Survey Area No. **EASEMENT INFORMATION** LEGEND: A - Appurtenant Easement E - Encumbering Easement R - Encumbering Easement (Road)

Easement Reference	Purpose	Width (Metres)	Origin	Land Benefited / In Favour of
E-1 & E-3	Carriageway	See Diagram	PS730853W	Lots 6 & 7 on PS730853W
E-2	Pipelines or Ancillary Purposes	See Diagram	PS815341E - Sec 136 of the Water Act 1989	Coliban Region Water Corporation
E-3 & E-4	Pipelines or Ancillary Purposes	See Diagram	PS834199W - Sec 136 of the Water Act 1989	Coliban Region Water Corporation
E-5 & E-6	Pipelines or Ancillary Purposes	See Diagram	This Plan - Sec 136 of the Water Act 1989	Coliban Region Water Corporation
E-5 & E-7	Drainage	See Diagram	This Plan	City of Greater Bendigo
E-8	Carriageway	See Diagram	This Plan	City of Greater Bendigo

PROVENANCE ESTATE - STAGE 3 (53 LOTS)

AREA OF STAGE - 3.760ha

SHEET 1 OF 6

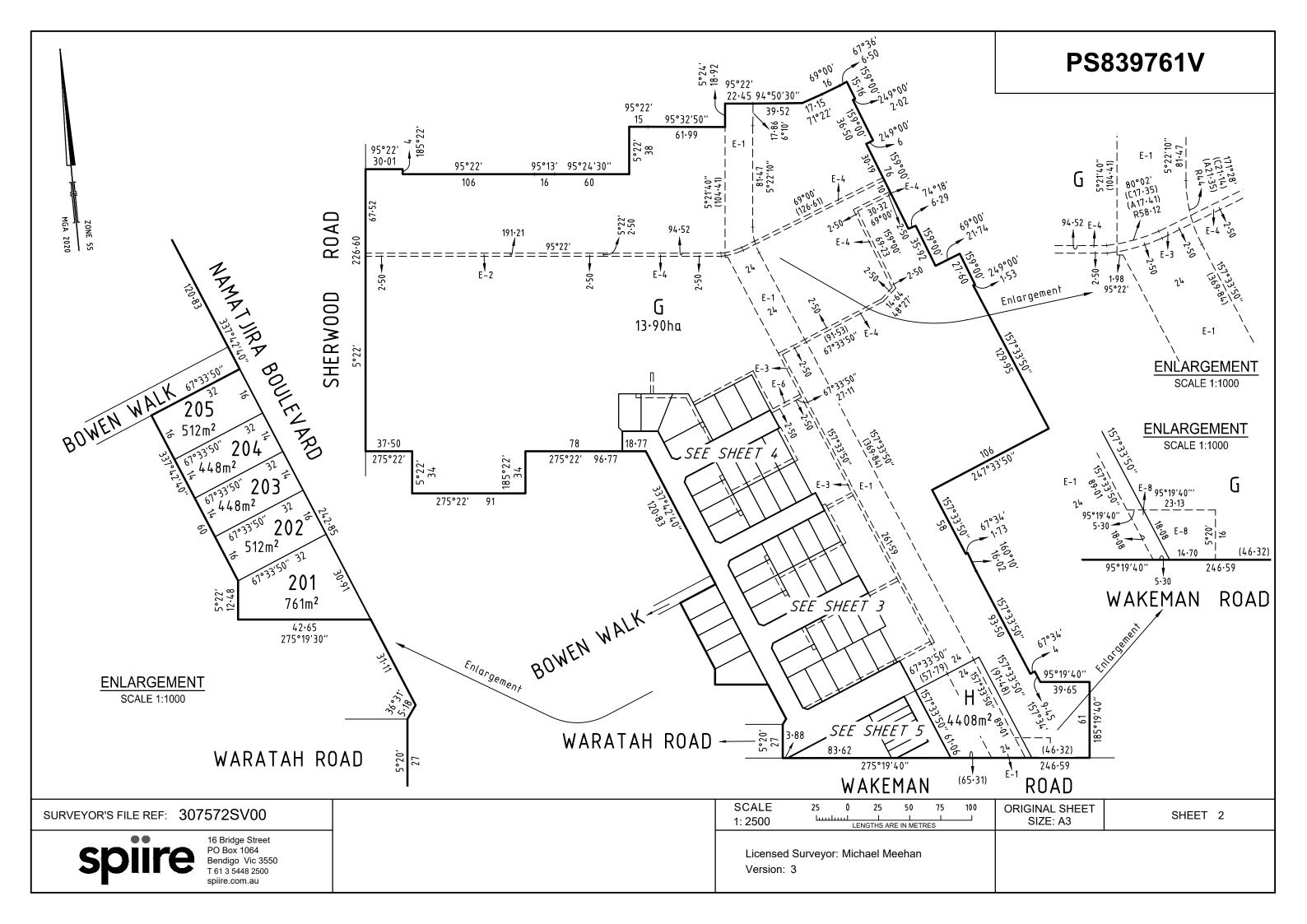


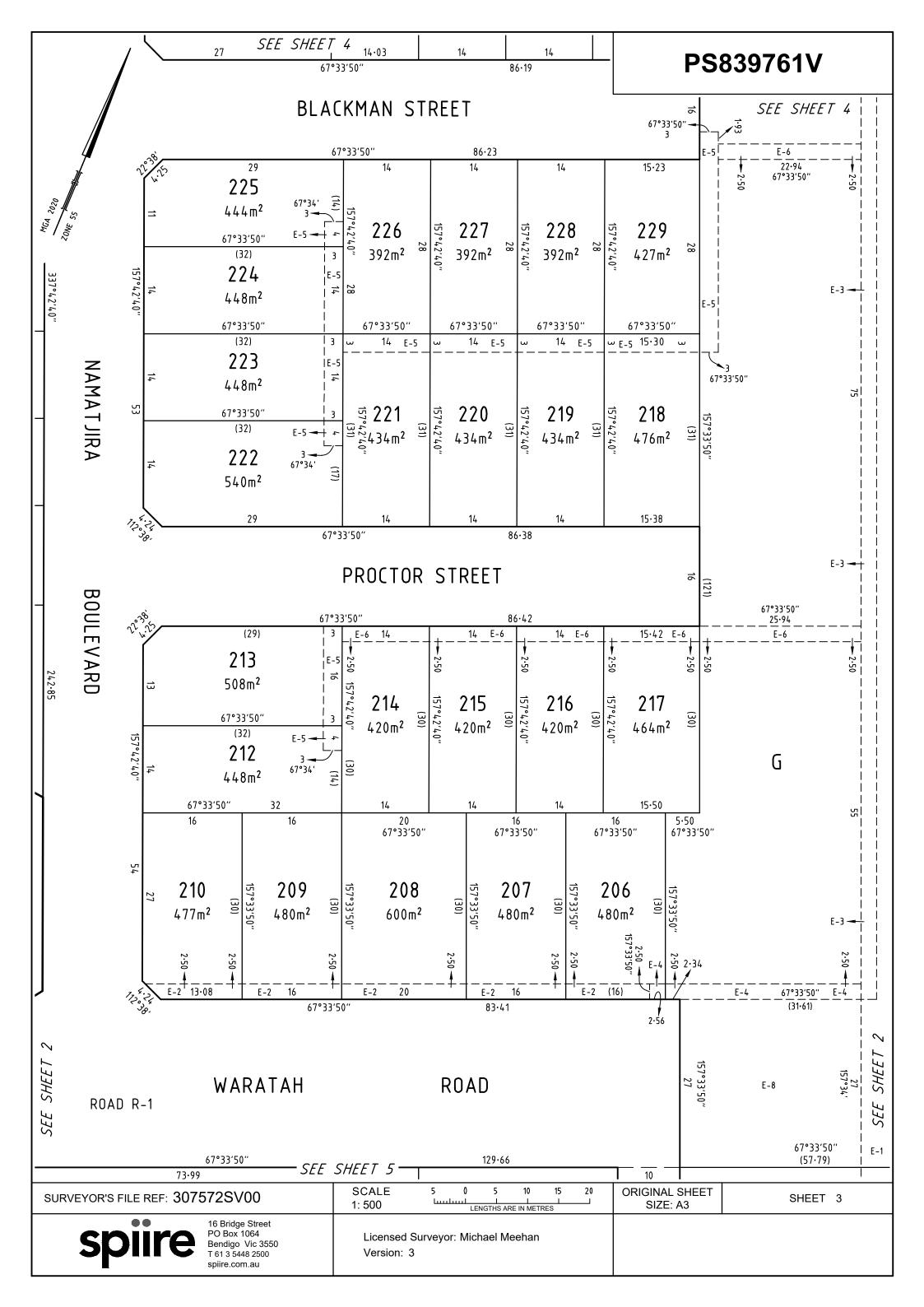
16 Bridge Street PO Box 1064 Bendigo Vic 3550 T 61 3 5448 2500 spiire.com.au

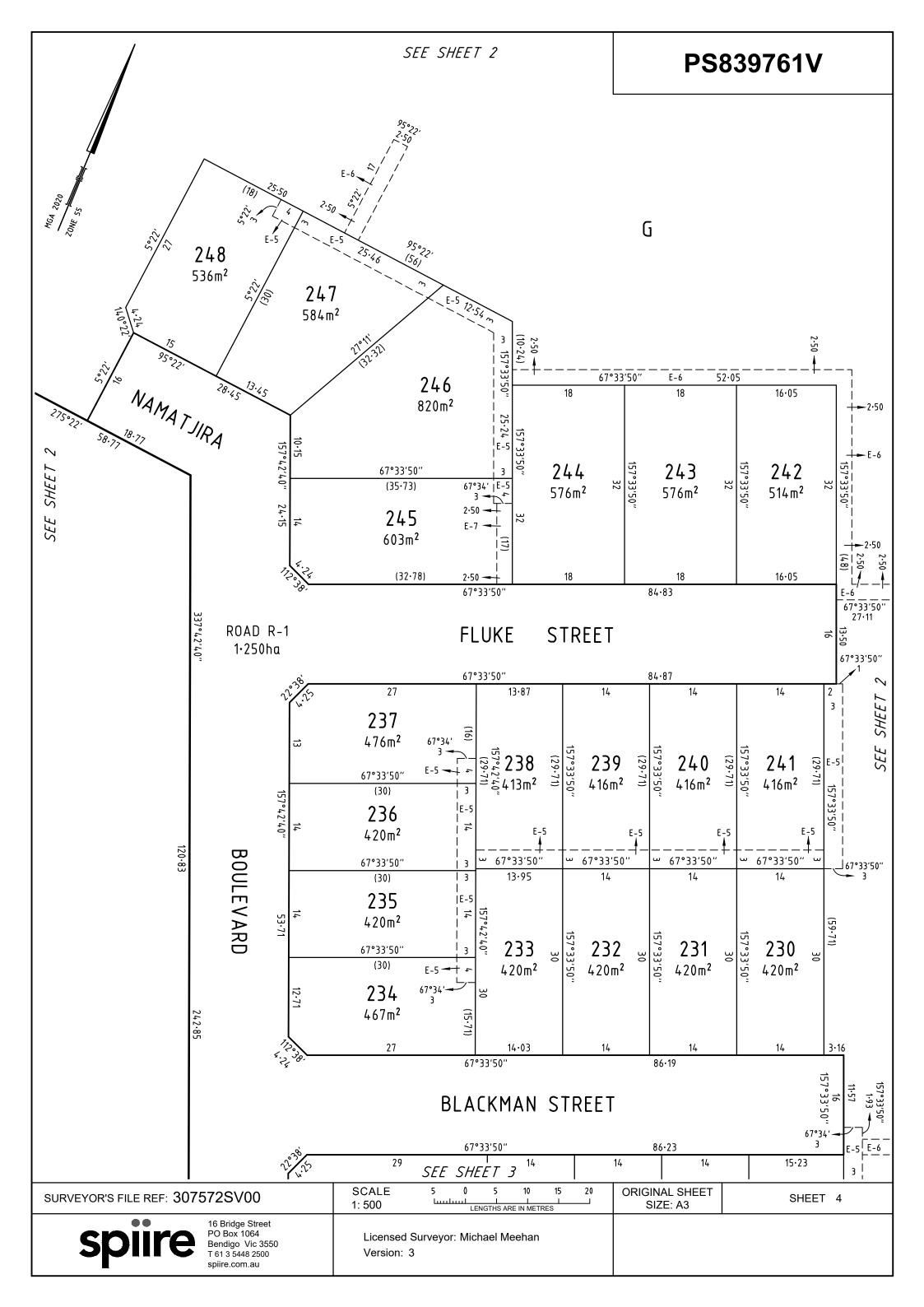
JRVEYORS FILE REF:	307572SV00	SIZE: A3	
	00001/00	ORIGINAL SHEET	

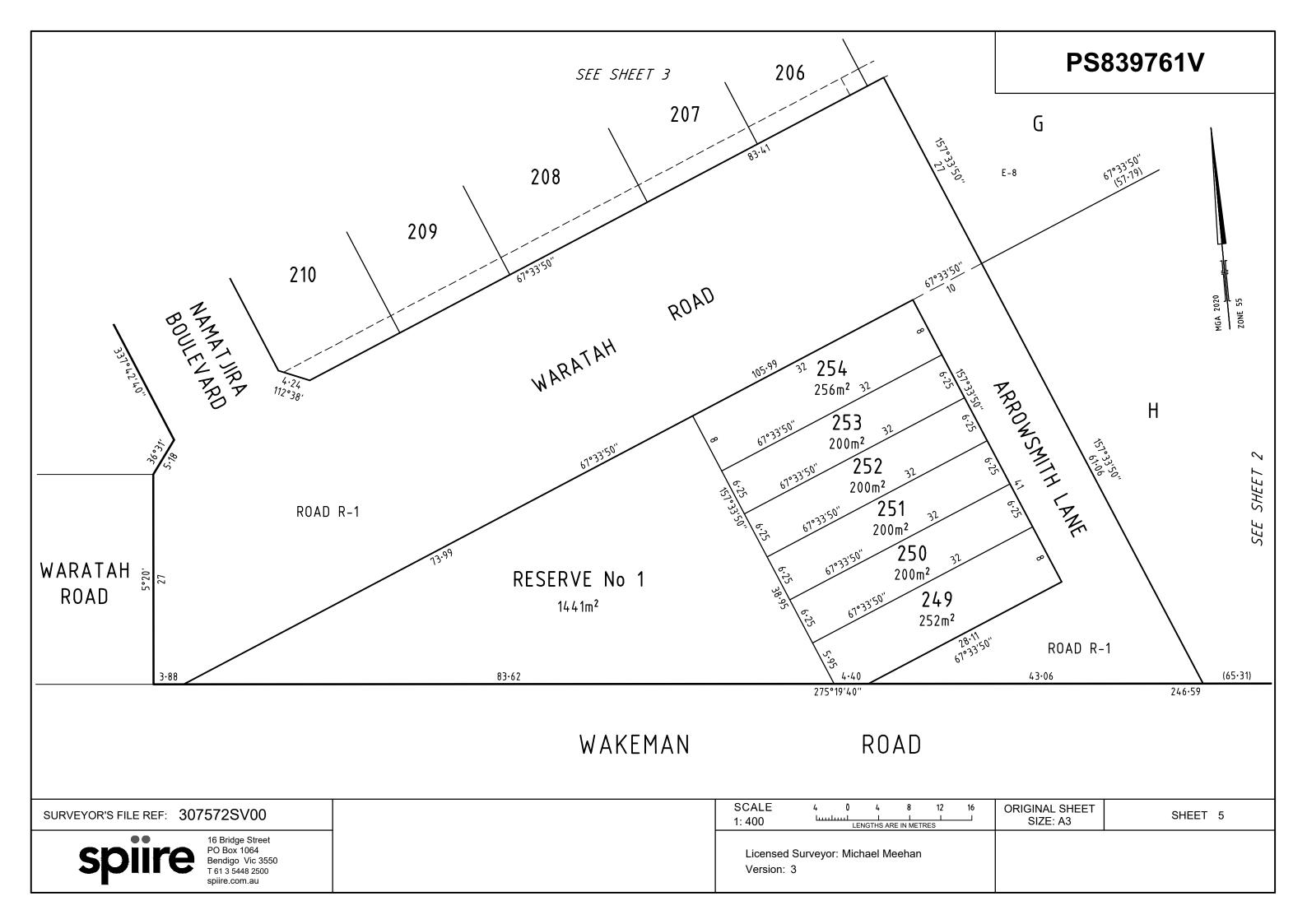
Licensed Surveyor: Michael Meehan

Version: 3









PS839761V

CREATION OF RESTRICTION No. 1

The following restriction is to be created upon registration of this plan:

The registered proprietors of the burdened land covenant with the registered proprietors of the benefited land as set out in the restriction with the intent that the burden of the restriction runs with and binds the burdened land and the benefit of the restriction is annexed to and runs with the benefited land.

Burdened Land: Lots 201 to 210 (both inclusive) and 212 to 254 (both inclusive) on this plan Benefited Land: Lots 201 to 210 (both inclusive) and 212 to 254 (both inclusive) on this plan

Restriction:

The burdened land must not be used or developed other than in accordance with the provisions recorded in the Memorandum of Common Provisions with dealing number AA7644.

Expiry Date:

This restriction will expire 10 years after the date of registration of this plan.